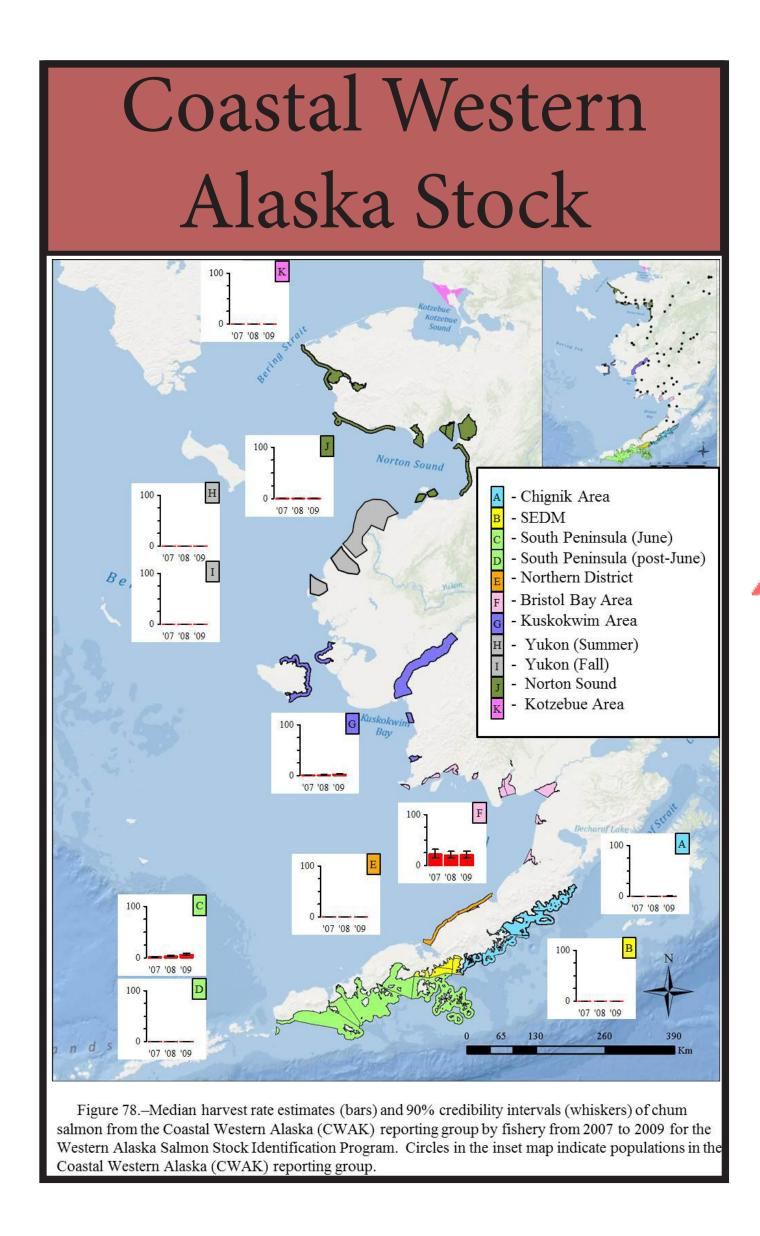


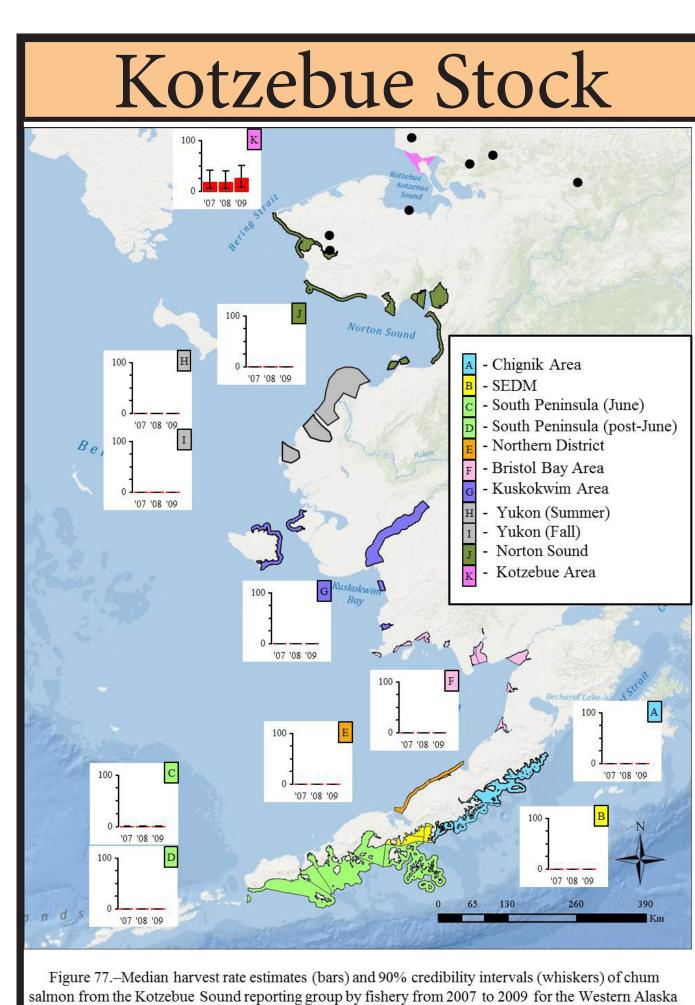
years of the study.

stock (reporting group).

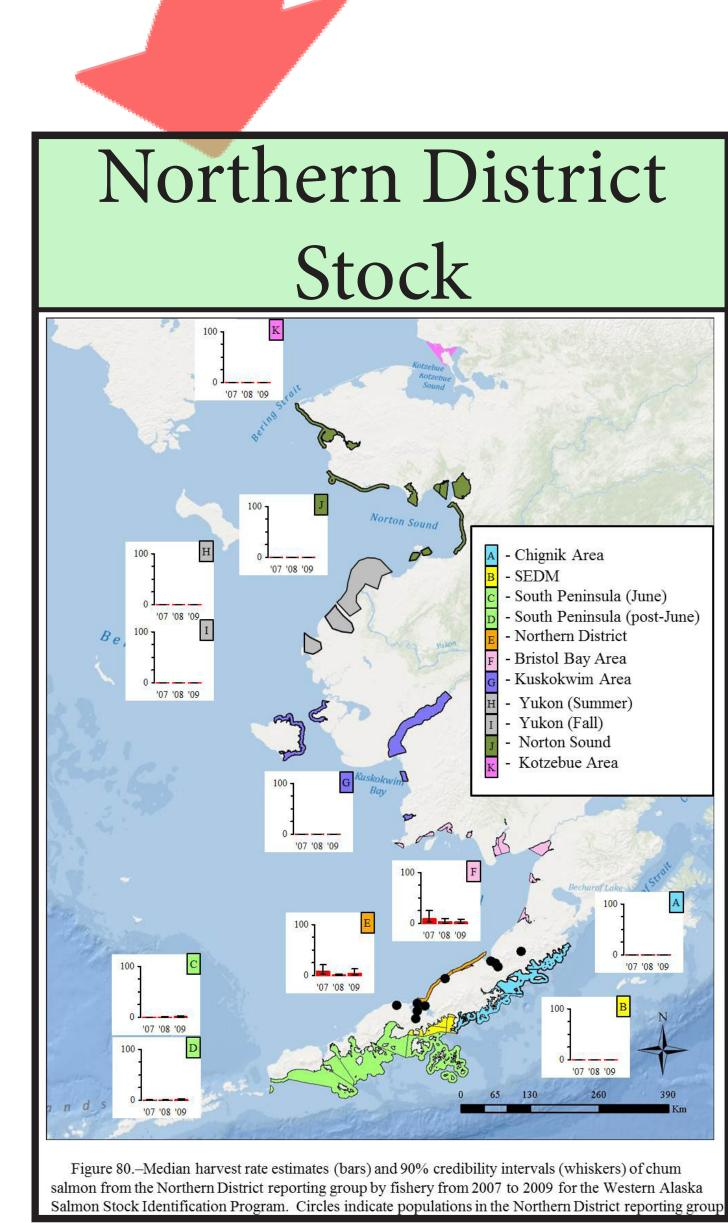
This poster reproduces figures 77 to 83 (pp. 308-314) from the ADF&G Special Publication No. 12-25: Harvest and Harvest Rates of Chum Salmon Harvests in Fisheries of the Western Alaska Salmon Stock Identification Program (WASSIP) 2007-2009. Harvest rate is the WASSIP commercial harvest divided by the total run within the WASSIP area for a given stock (reporting group) expressed as a percent. This report is available online at http://www.adfg.alaska.gov/index.cfm?adfg=wassip.reports.

## WESTERN ALASKA SALMON STOCK IDENTIFICATION PROGRAM (WASSIP): CHUM SALMON: IN WHAT FISHERIES WERE A GIVEN STOCK HARVESTED (HARVEST RATE)?





on Stock Identification Program. Circles indicate populations in the Kotzebue Sound reporting gro



## Stocks Identified

## Asia Kotzebue Soun Upper Yukon River CWAK Northern District Northwest District Map of collections in the WASSIP chum salmon baseline. Each dot South Peninsula

Chignik/Kodiak

East of Kodiak

represents a collection, and the color of the dot represents the reporting group membership of the collection.

