Susitna-Watana Hydroelectric Project Terrestrial Wildlife Resources

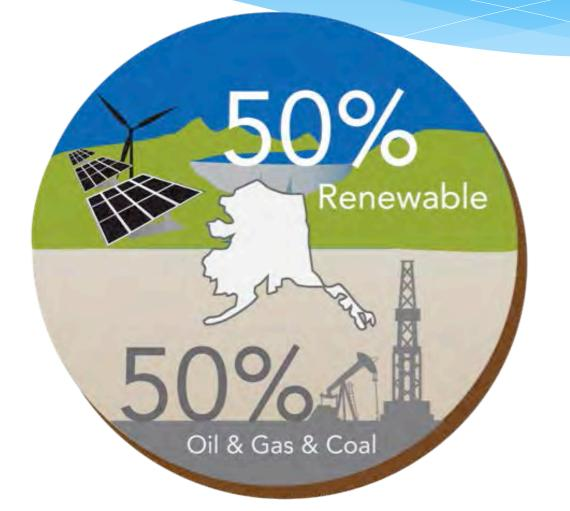
Mark Burch and Kim King

RC2 Tab

Source material - http://www.susitnawatanahydro.org/study-plan/



The State of Alaska and Legislature have set a goal to obtain 50 percent of the state's power from renewable sources by 2025.



The State of Alaska and Legislature have set a goal to obtain 50 percent of the state's power from renewable sources by 2025.

1950s

First studies conducted by U.S. Bureau of Reclmation.

1980s

Alaska State studies project but oil prices cause state to postpone.

2010 Renewable Energy Goal by 2025

2011


Alaska Legislature unanimously authorizes Alaska Energy Authority to pursue Susitna-Watana Hydro.

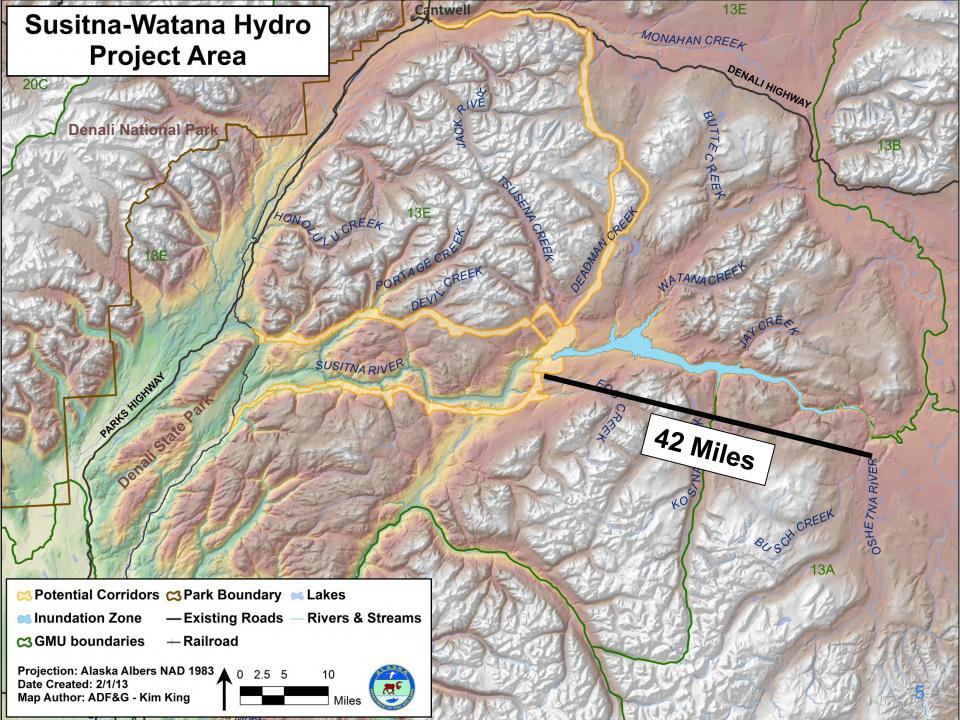
> 2012 Studies begin on Susitna River and surrounding areas

Proposed Dam: 735 feet above bedrock


Proposed Inundation Area Oct 2012

Photo by Nick Demma ADF&G

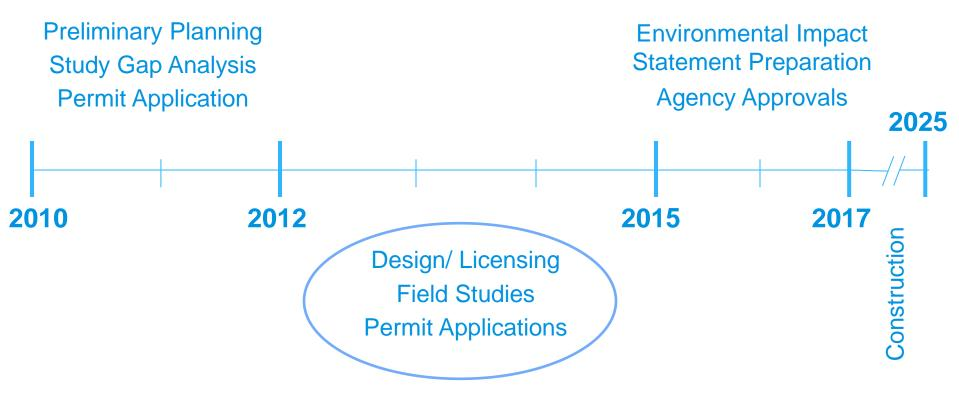




The FERC Integrated Licensing Process (ILP) allows agencies and the public to weigh in on the proposed project.



The FERC Integrated Licensing Process (ILP) allows agencies and the public to weigh in on the proposed project.



The ILP involves planning, review, approval and implementation of a Study Plan.

The Study Plan addresses the following areas:

- Geology and Soils
- Water Resources
- Instream Flow
- Fish/ Aquatics & Beluga
- Wildlife
- Botany

- Recreation
- Culture and Paleontology
- Subsistence
- Socioeconomics
- Transportation
- Project Safety

The ILP involves planning, review, approval and implementation of a Study Plan.

The Study Plan addresses the following areas:

- Geology and Soils
- Water Resources
- Instream Flow
- Fish/ Aquatics & Beluga
- Wildlife
- Botany

- Recreation
- Culture and Paleontology
- Subsistence
- Socioeconomics
- Transportation
- Project Safety

The Wildlife Study Plans will provide baseline data for assessments of potential Project impacts.

Potential Impacts on Wildlife

- Habitat Loss/ Alteration
- Blockage of Movements
- Disturbance
- Increased Hunter Access



Wildlife Studies are being conducted on multiple species in the Project vicinity.

Wildlife Studies in the Project vicinity:

- Moose
- Caribou
- Dall's Sheep
- Wolverines
- Large Carnivores*
- Ptarmigan
- Terrestrial Furbearers

- Aquatic Furbearers
- Bats & Small Mammals
- Eagles/ Raptors
- Waterbirds
- Landbirds/ Shorebirds
- Wood Frog
- Wildlife Habitat Evaluation

Wildlife Studies are being conducted on multiple species in the Project vicinity.

Wildlife Studies in the Project vicinity:

- Moose
- Caribou
- Dall's Sheep
- Wolverines
- Large Carnivores*
- Ptarmigan
- Terrestrial Furbearers



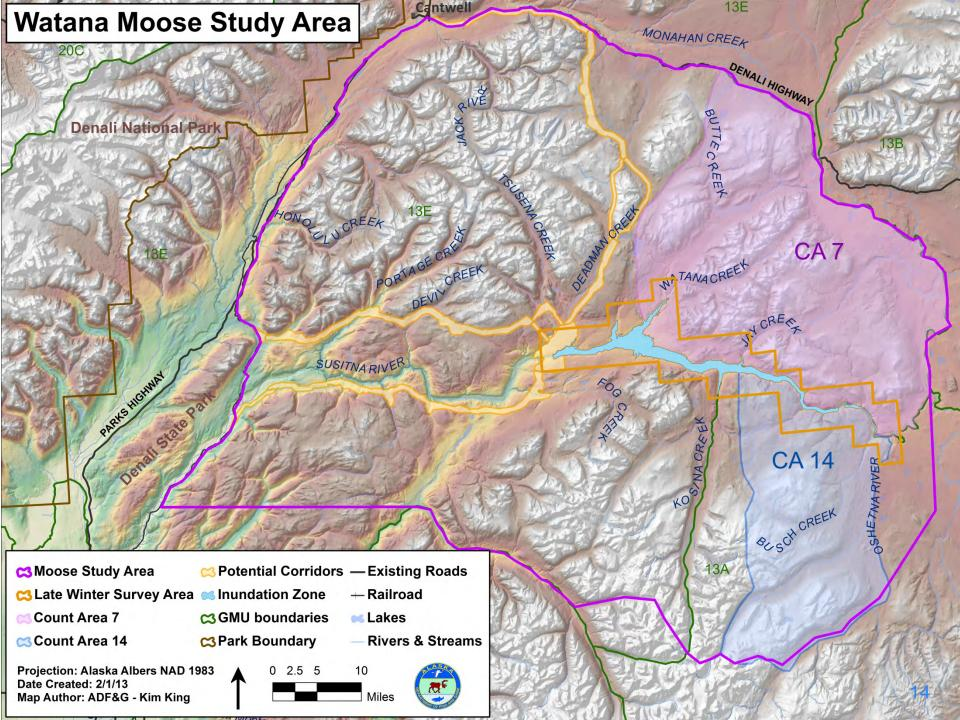
- Aquatic Furbearers
- Bats & Small Mammals
- Eagles/ Raptors
- Waterbirds
- Landbirds/ Shorebirds
- Wood Frog
- Wildlife Habitat Evaluation

ADF&G is monitoring the distribution, abundance, productivity, and survival of **moose** in the Project vicinity.

This study involves:

- Monthly Telemetry of VHF Radio collars
- Monitoring ARGOS Satellite-linked GPS collars
- A GeoSpatial Population Estimation (GSPE) Survey
- Traditional Count Area Surveys
- Late Winter Inundation Surveys
- Twinning/Calving Surveys
- Browse Surveys



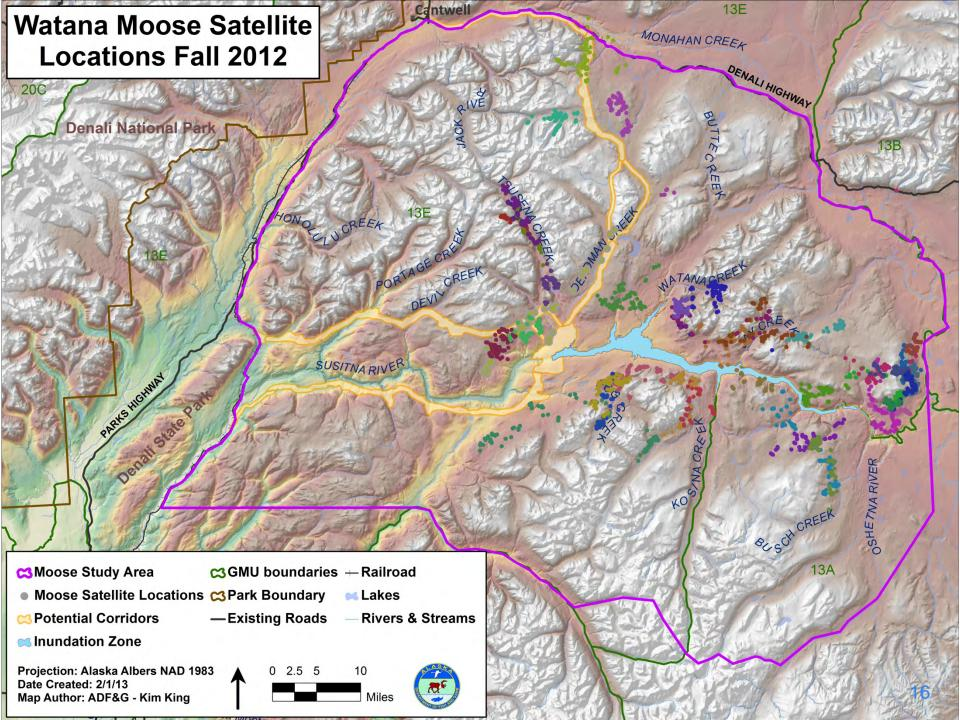


100 Moose VHF and GPS collars will be deployed in the study area.





Collar Type	Sex	Oct 2012	Mar 2013	Total
VHF	Bulls	3	17	20
	Cows	7	33	40
GPS	Bulls	14	0	14
	Cows	26	0	26
TOTAL		50	50	100



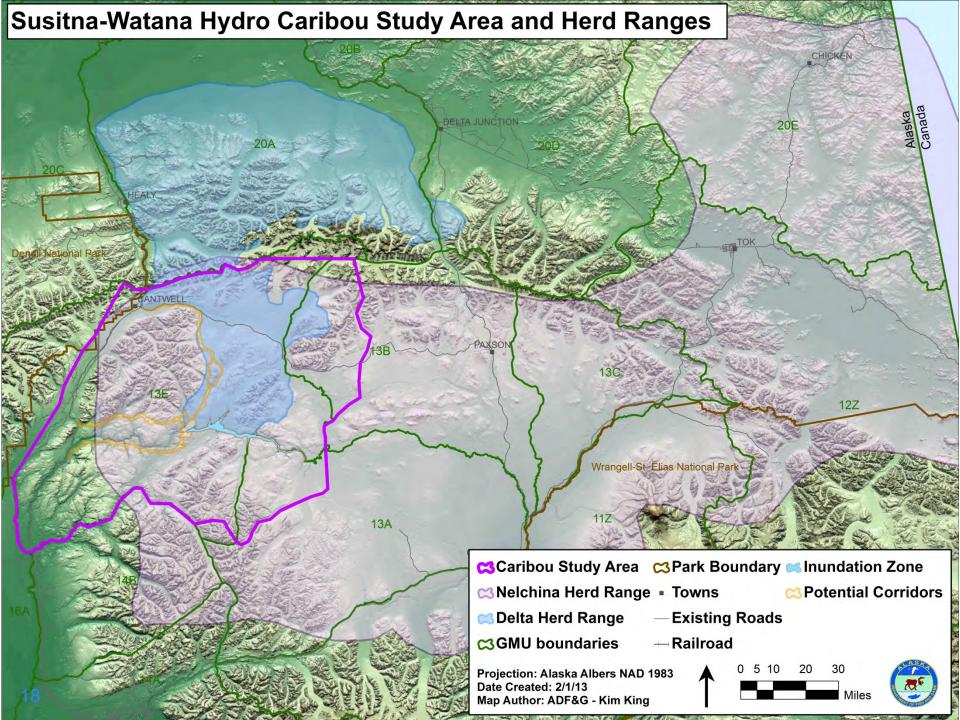
ADF&G is monitoring the distribution, abundance, movements, and productivity of Nelchina and Delta caribou in the Project vicinity.

This study involves:

- Monthly Telemetry of VHF Radio collars
- Monitoring ARGOS Satellite-linked GPS collars
- Calving Surveys





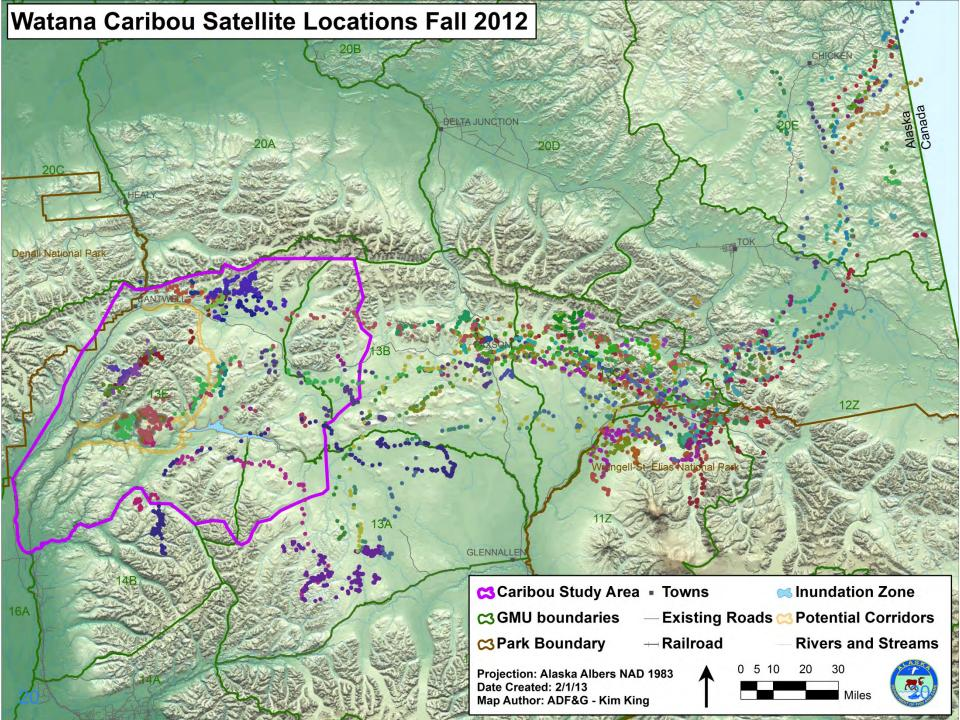


90 Caribou VHF and Satellite Collars were deployed in 2012.

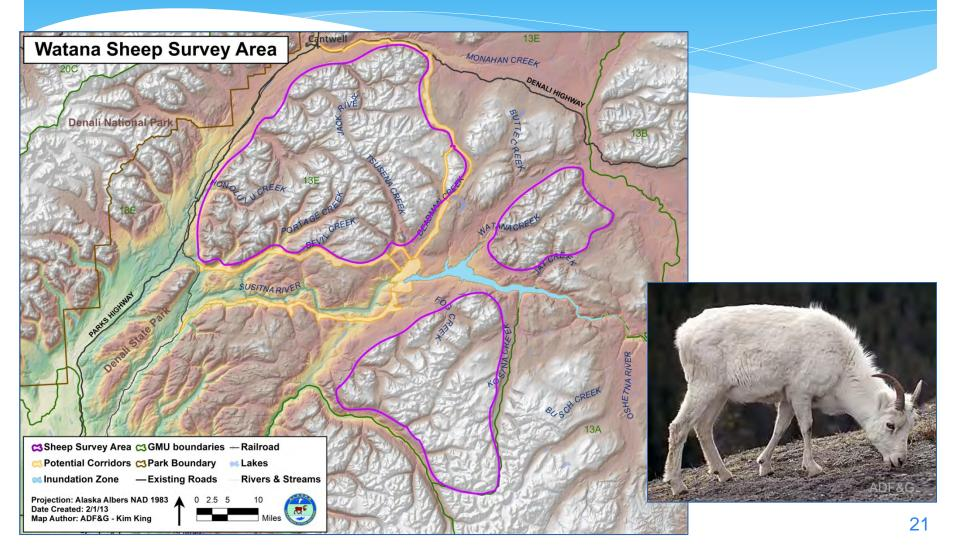




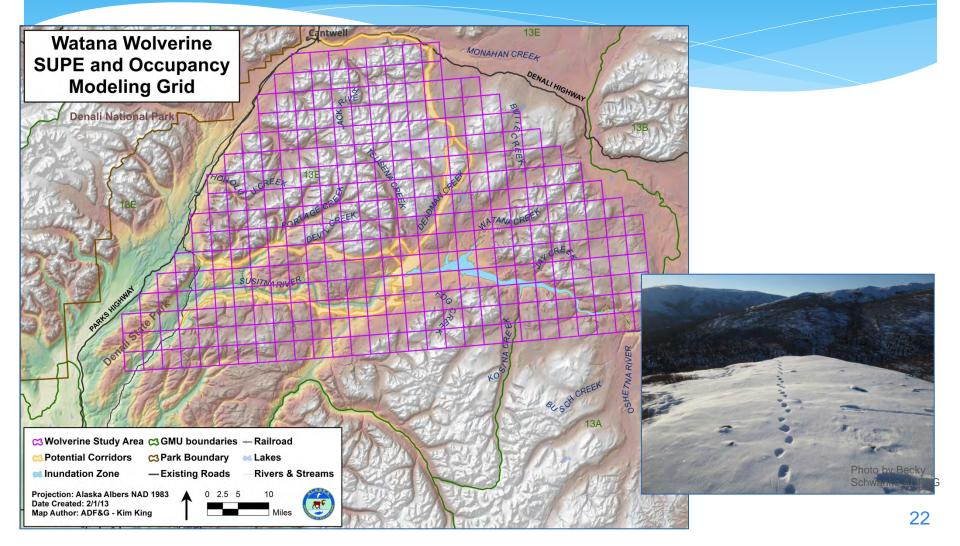
Collar Type	Sex	Apr 2012	Oct 2012	Total
VHF	Bulls	15	15	30
GPS	Bulls	8	10	18
	Cows	0	42	42
TOTAL		23	67	90



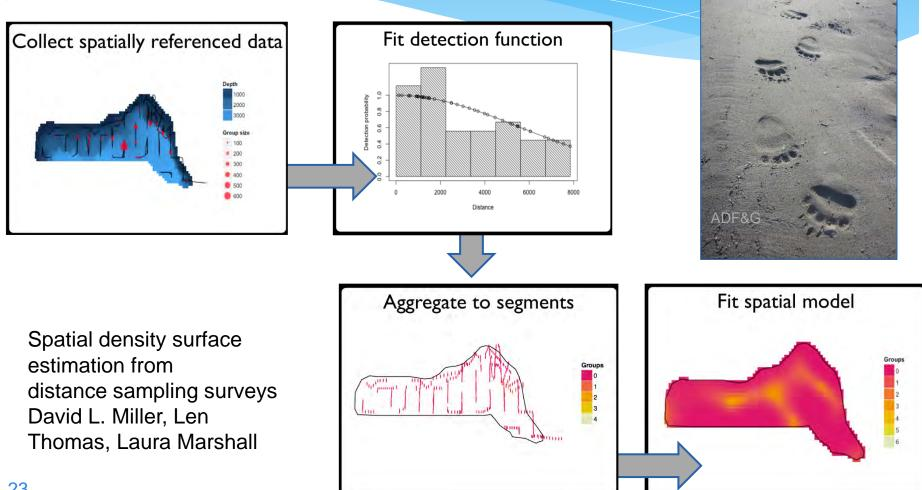
ADF&G will fly a survey of all suitable **Dall's Sheep** habitat in the Project vicinity.

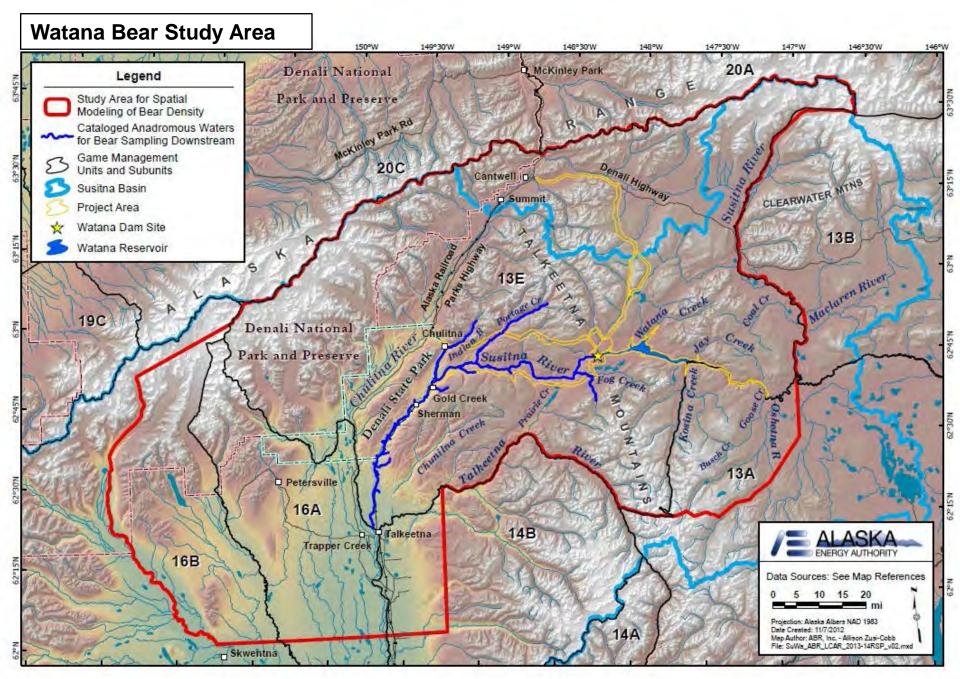


ADF&G will conduct a Sample Unit Probability Estimator (SUPE) and Occupancy Modeling on wolverines in the Project vicinity.



Spatial-line transect modeling will be used to estimate bear populations in the Project vicinity from ADF&G 2000-2004 data.





Looking downstream from the proposed dam site

Mount McKinley

Photo by Becky Schwanke ADF&G