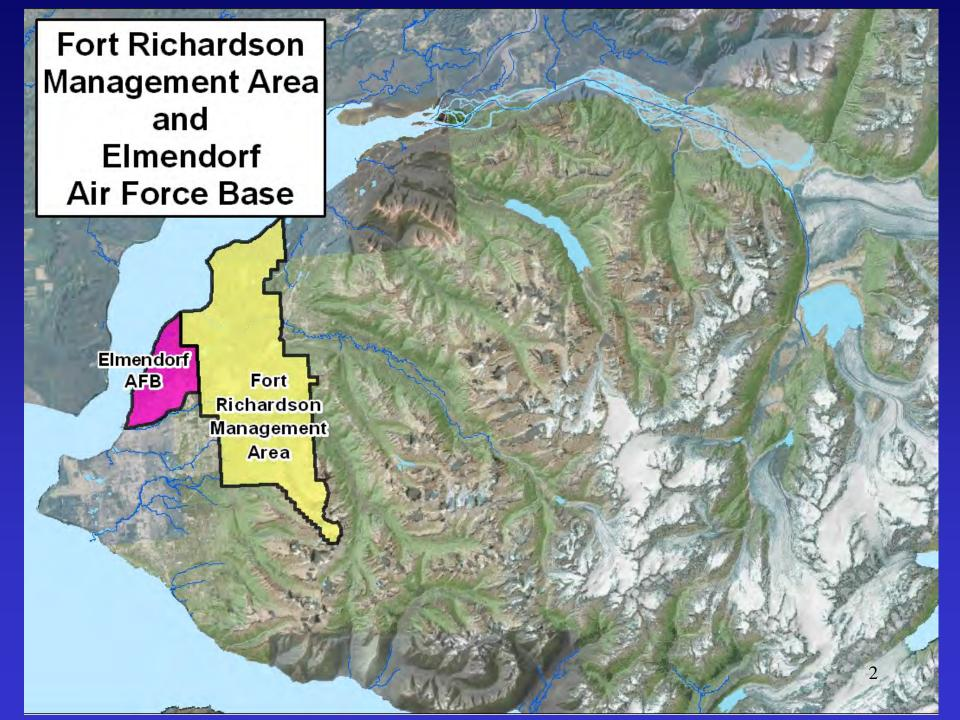
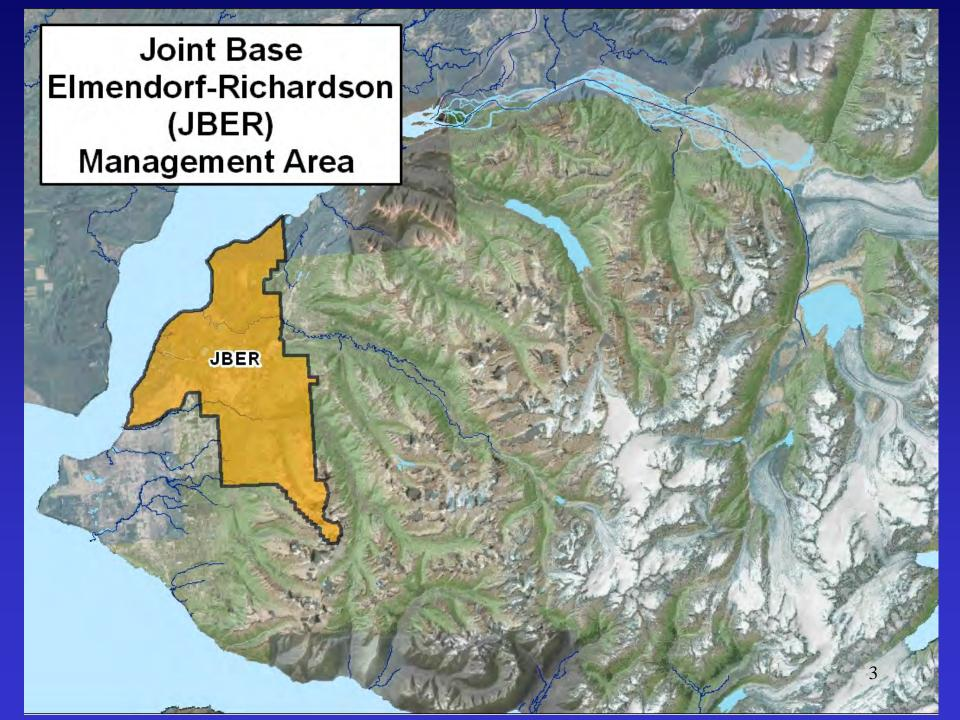
Effect of Proposal: Reauthorize the antlerless moose hunt in the JBER Management Area

Department Recommendation: Adopt

Rationale: Department proposal

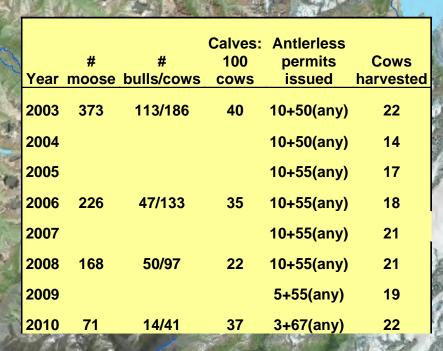




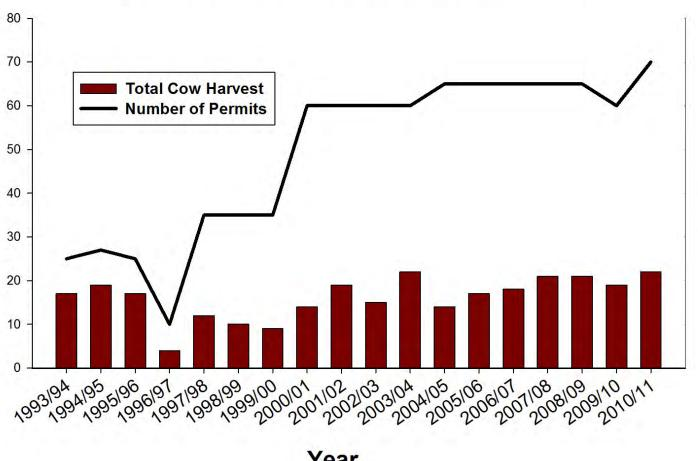


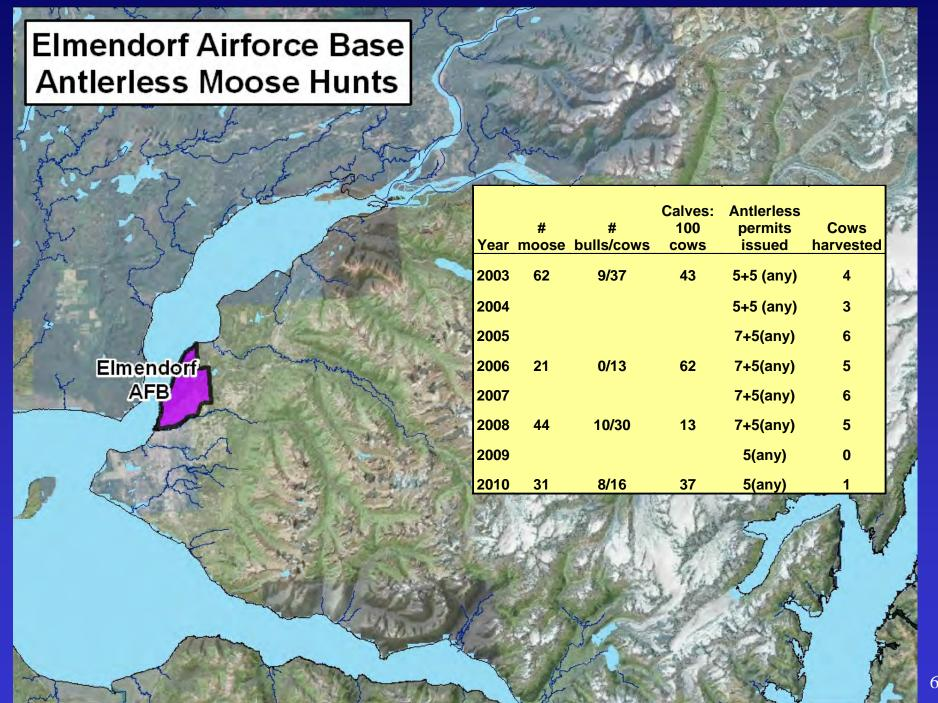
Fort

Richardson

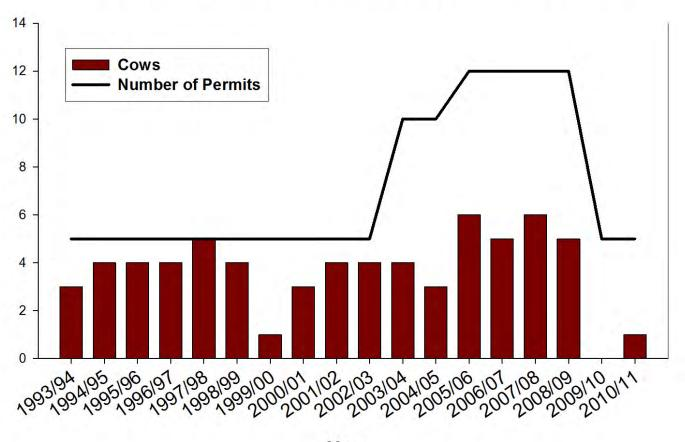


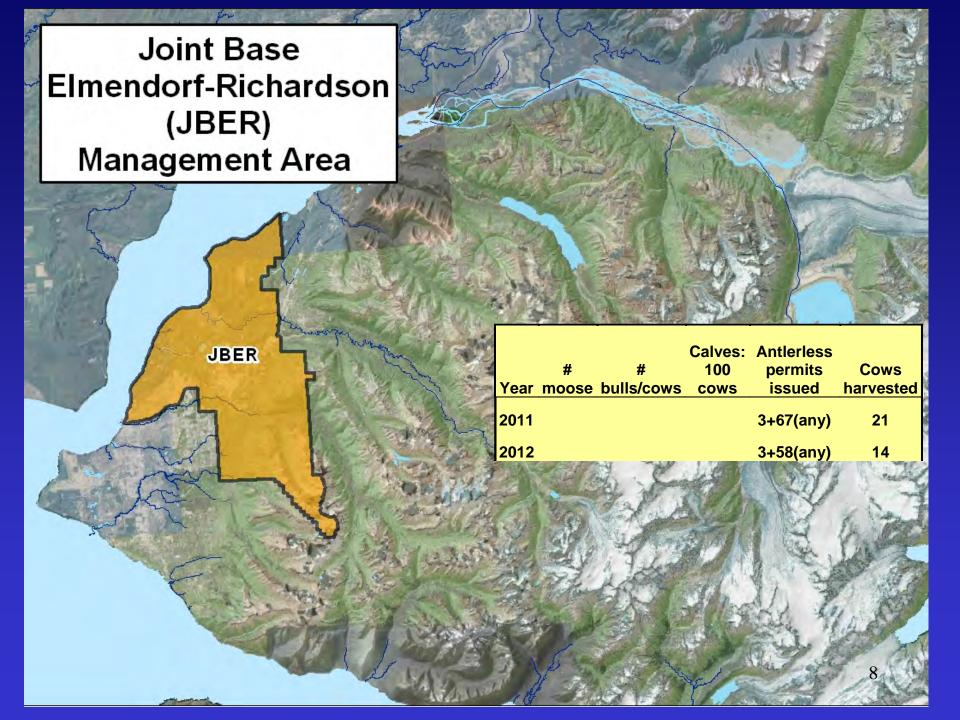
Fort Richardson Antlerless Moose Harvest





Elmendorf AFB Antlerless Moose Harvest





Effect of Proposal: Reauthorize the antlerless moose hunt in the Twentymile, Portage, and Placer drainages of Units 7 and 14C

Department Recommendation: Adopt

Rationale: Department proposal

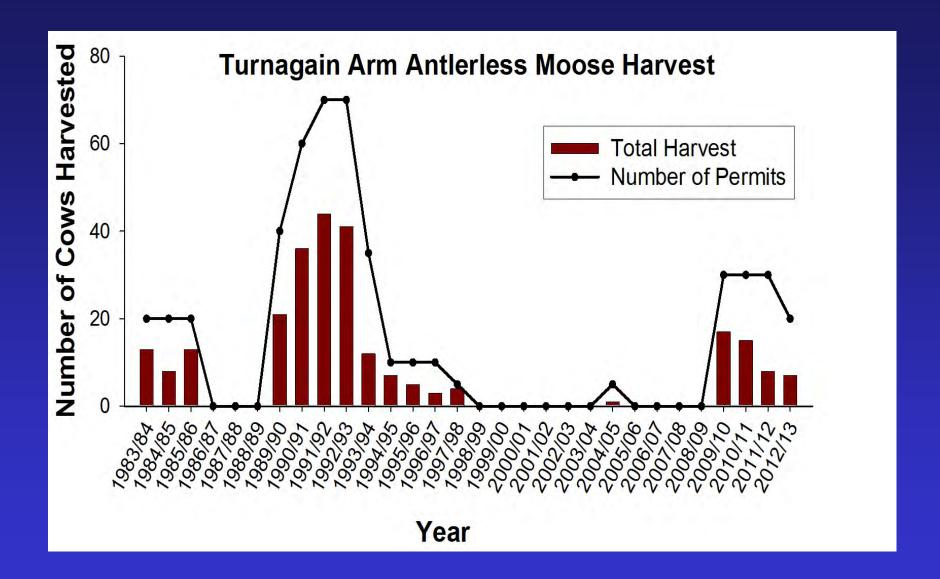
Approved by Anchorage and Seward Advisory Committees

Placer and Twentymile Antlerless Moose Hunts

Twentymile

Year	# moose	# bulls/cows	Calves: 100 cows	Antlerless permits issued	Cows harvested
2003	185	27/106	49	0	0
2004	94	27/44	52	5	1
2005				0	0
2006				0	0
2007				0	0
2008	192	40/121	25	0	0
2009	138	18/94	28	30	17
2010	160	24/81	68	30	15
2011	178	25/119	29	30	8
2012				20	7

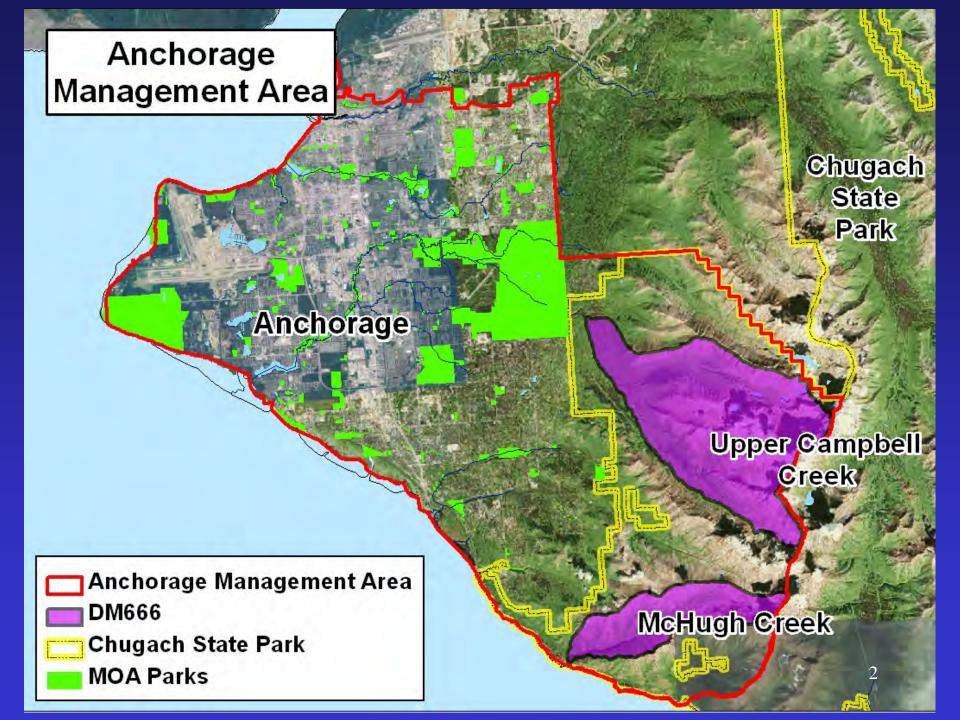
Placer



Effect of Proposal: Reauthorize the antlerless moose hunt in the Anchorage Management Area

Department Recommendation: Adopt

Rationale: Department proposal





Anchorage

Upper Campbell Creek

McHugh Creek

Year	# moose	# bulls/cows	Calves: 100 cows	Antlerless permits issued	Cows harvested
2003	117	21/79	22	0	0
2004	97	15/53	40	0	0
2005				4 4	
2006				4 3	
2007				8 5	
2008				8	5
2009				10	5
2010				10	6
2011				10	2
2012				10	2

Effect of Proposal: Reauthorize the antlerless moose hunt in the Birchwood Management Area and the remainder of Unit 14C

Department Recommendation: Adopt

Rationale: Department proposal

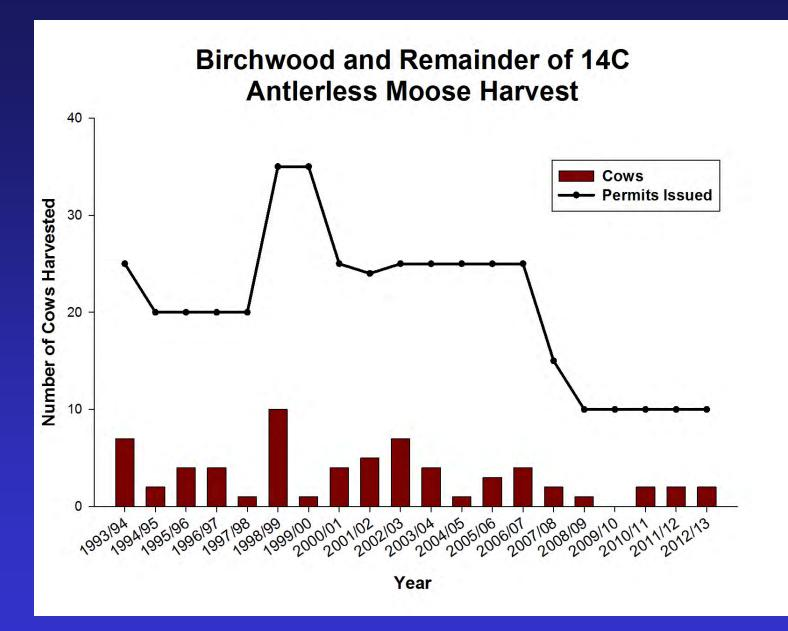
Birchwood Management Area, Hunter/Knik, and Peters Creek Antlerless Moose Hunts



	Year	Antierless permits issued	Cows harvested				
	BIRCHWOOD						
ĺ	2004	5	0				
	2005	5	0				
	2006	5	0				
	2007	5	0				
	2008	0	0				
	2009	0	0				
	2010	0	0				
	2011	0	0				
	2012	0	0				

The second second	Year	Antlerless permits issued	Cows harvested
200		PETERS CR	EEK
0.74	2004	10	0
	2005	10	2
	2006	10	2
	2007	5	0
Q	2008	5	0
3	2009	5	0
í	2010	5	1
N.	2011	5	1
	2012	5	1

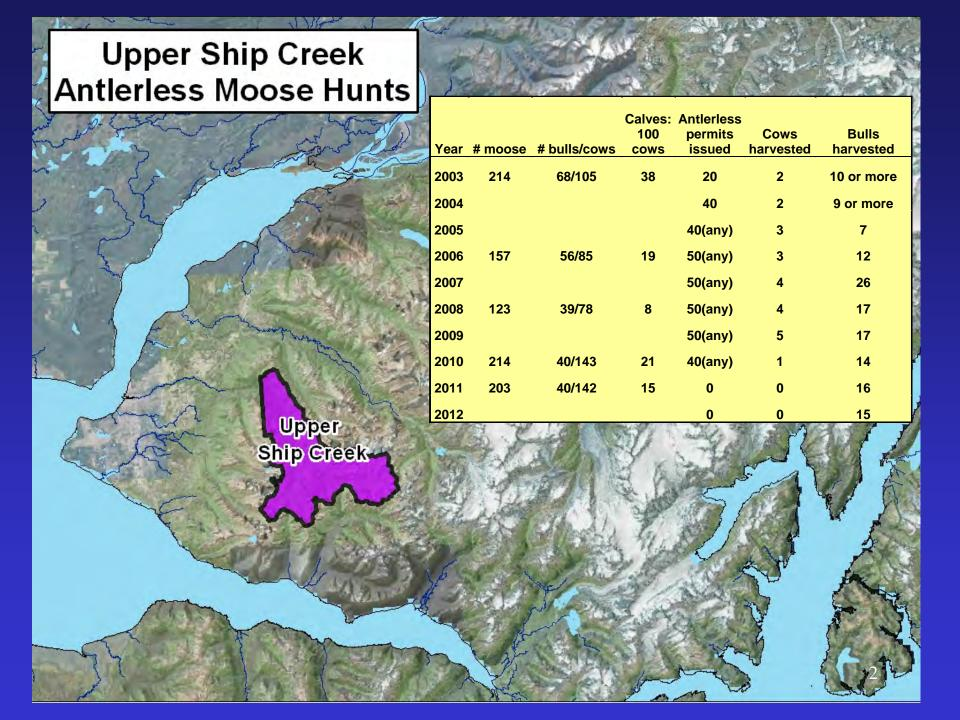
	Antlerless	
	permits	Cows
Year	issued	harvested
	HUNTER/K	NIK
2004	10	1
2005	10	1
2006	10	3
2007	5	3
2008	5	1
2009	5	1
2010	5	1
2011	5	1
2012	5	1
77	20.	VA V
10	7	



Effect of Proposal: Reauthorize the antlerless moose portion of the any-moose drawing permit hunt In the upper Ship Creek drainage in Unit 14C

Department Recommendation: Adopt

Rationale: Department proposal



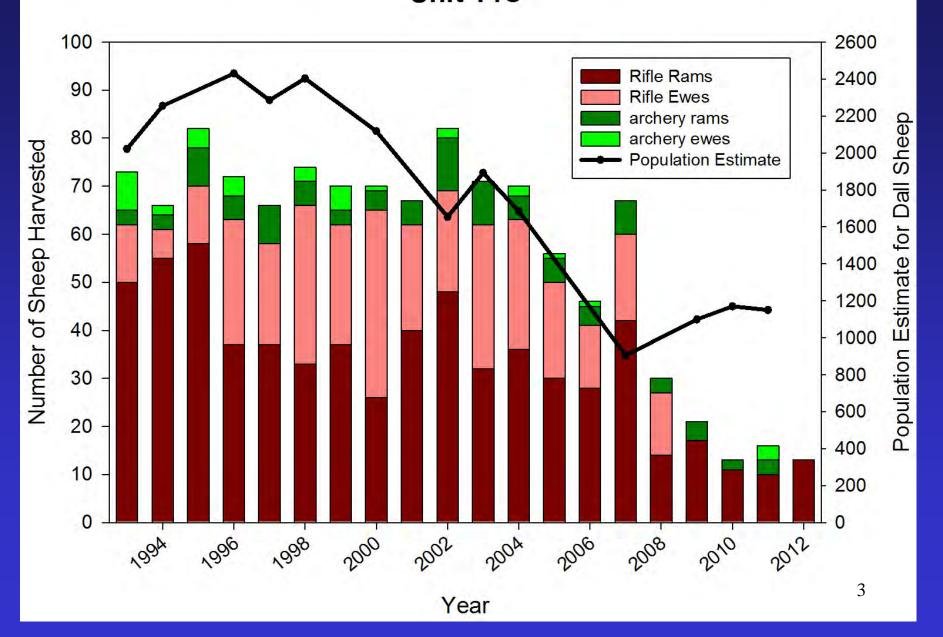
Effect of Proposal: Provide department biologist the discretion to reduce the number of drawing hunt permits issued for Dall sheep in Chugach State Park by 50%, and to remove the full-curl harvest requirement

Department Recommendation: Do not adopt

Rationale: Discretionary authority already possessed by department

			Number of	
Location	Hunt	Res vs. Non	Permits	Season Dates
Central	DS123	Residents	1	Aug. 10-Sept. 30
Northeast	DS224	Nonresidents	1	Aug. 10-Aug. 22
	DS124	Residents	2	Aug. 10-Aug. 22
	DS125	Residents	3	Aug. 23-Sept. 4
	DS126	Residents	3	Sept. 5-Sept. 17
Northwest	DS130	Residents	5	Aug. 10-Aug. 22
	DS230	Nonresidents	1	Aug. 10-Aug. 22
	DS131	Residents	5	Aug. 23-Sept. 4
	DS231	Nonresidents	1	Aug. 23-Sept. 4
	DS132	Residents	5	Sept. 5-Sept. 17
	DS232	Nonresidents	1	Sept. 5-Sept. 17
Upper Eagle River	DS233	Nonresidents	1	Aug. 23-Sept. 4
	DS134	Residents	1	Aug. 10-Aug. 22
	DS135	Residents	1	Sept. 5-Sept. 17
Southwest	DS136	Residents	7	Aug. 10-Aug. 22
	DS236	Nonresidents	1	Aug. 10-Aug. 22
	DS137	Residents	7	Aug. 23-Sept. 4
	DS237	Nonresidents	1	Aug. 23-Sept. 4
	DS138	Residents	7	Sept. 5-Sept. 17
	DS238	Nonresidents	1	Sept. 5-Sept. 17
West	DS140	Residents	58	Oct. 1-Oct. 10
(Archery Only)	DS240	Nonresidents	3	Oct. 1-Oct. 10
West Eklutna	DS141	Residents	25	Sept. 6-Sept. 30
(Archery Only)	DS242	Nonresidents	1	Sept. 6-Sept. 30

Dall Sheep Harvest and Population Estimate Unit 14C



Effect of Proposal: Require at least 3 drawing permits and no more than 6 drawing permits be issues for DS123.

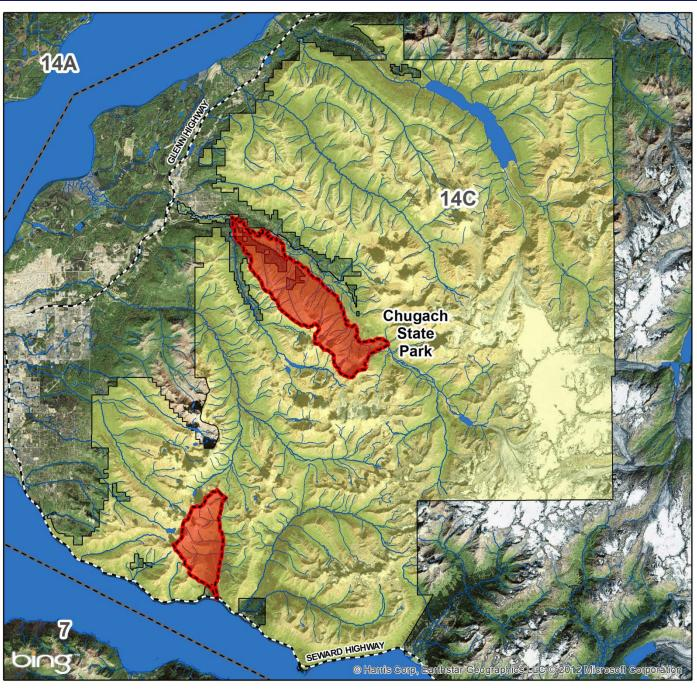
Department Recommendation: Do not adopt

Rationale:

- Discretionary authority
- Contradicts the reason the hunt was opened

DS123

- Created in 2005 by BOG action
- Opened 3 previously closed areas for Dall sheep
- 1 permit
- Created to make governor's tag more lucrative
- Supported by CSP because of small number (up to 2) hunters only in the area.



DS123 Sheep Drawing Permit Hunt



Hunt Area



Subunit Boundary



Chugach State Park

AREA DESCRIPTION: Unit 14C, that portion to include the following areas:

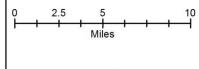
The Indian Creek drainage west of Indian Creek, excluding a 1/4-mile buffer along Powerline Pass trail; and

The south-side Eagle River drainage downstream of the Heritage Falls Creek drainage to, but not including, the South Fork Eagle River drainage.

These are non-contiguous areas and the permit holder can hunt one or both areas.









U:\WC\Coltrane\DS123\ds123.mxd 12/10/2012 skt

5 AAC 92.052 (6)

 Department biologists may limit the number of permittees hunting during the same time period and can restrict the area to be hunted.

Current Regulation for Dall Sheep in Unit 14C

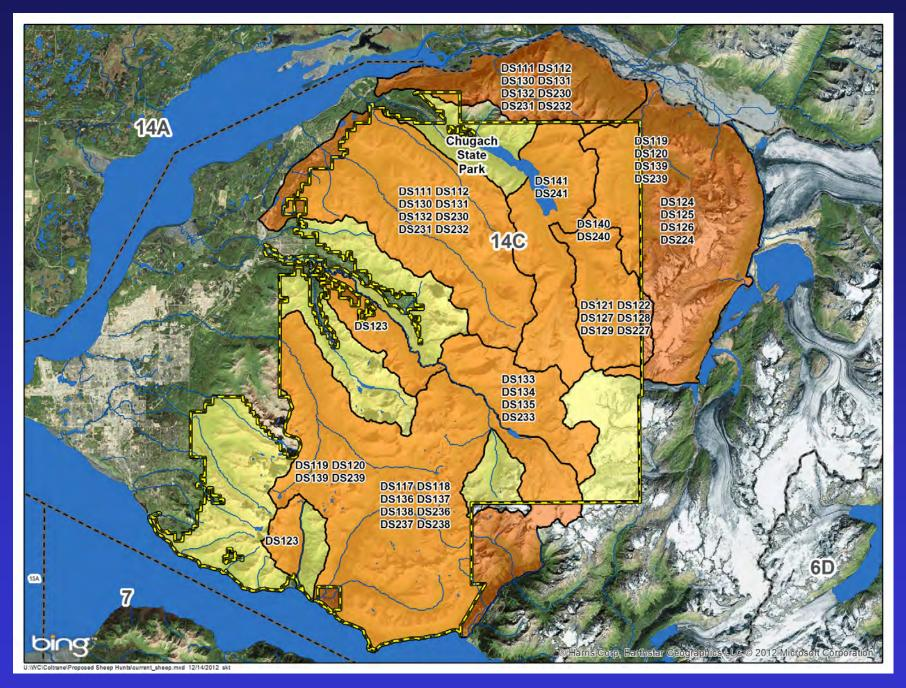
- Up to 240 full curl ram only permits
- 2012: 56 full curl ram permits
 - Including 1 full curl ram permit for DS123

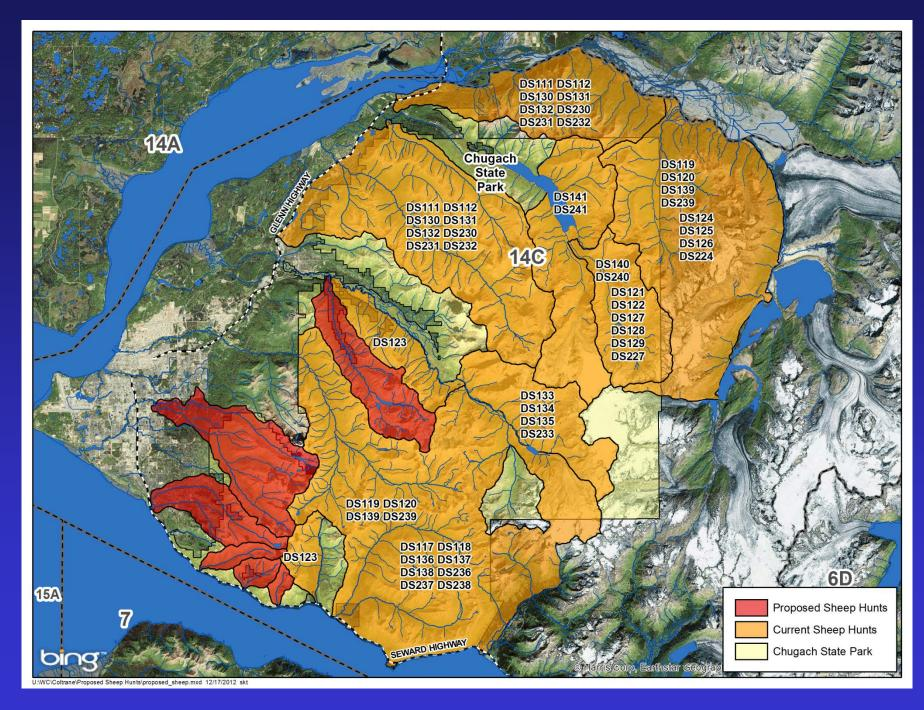
Effect of Proposal: Create a new drawing permit hunt for full curl rams in Chugach State Park in the drainages of Falls Creek, the South Fork of Eagle River, McHugh Creek, the north and south forks of Campbell Creek, Rainbow Creek and Rabbit Creek.

Department Recommendation: Take no action

Rationale:

- Some proposed areas do not support substantial numbers of sheep or rams
- Areas of conflict with sheep viewing and other users
- Additional areas addressed in Proposal 139





Effect of Proposal: Expand the hunt area for DS123 to include Ram Valley in Eagle River.

Department Recommendation: Take No Action

Department has the discretion but would

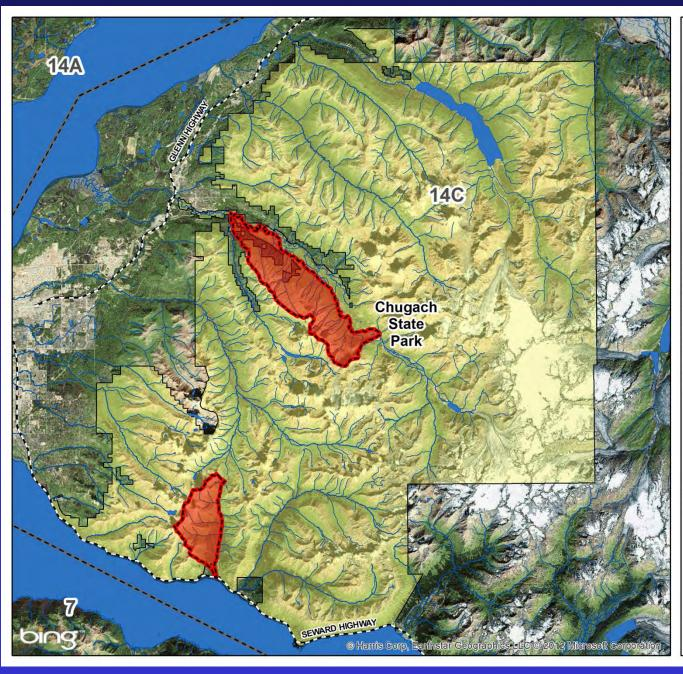
like Board approval

Proposed Amendments

Add additional hunt areas to DS123

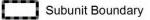
DS123

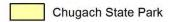
- Created in 2005 by BOG action
- Opened 3 previously closed areas for Dall sheep
- 1 permit
- Created to make governor's tag more lucrative
- Supported by CSP because of small number (up to 2) hunters only in the area.



DS123 Sheep Drawing Permit Hunt







AREA DESCRIPTION: Unit 14C, that portion to include the following areas:

The Indian Creek drainage west of Indian Creek, excluding a 1/4-mile buffer along Powerline Pass trail; and

The south-side Eagle River drainage downstream of the Heritage Falls Creek drainage to, but not including, the South Fork Eagle River drainage.

These are non-contiguous areas and the permit holder can hunt one or both areas.



